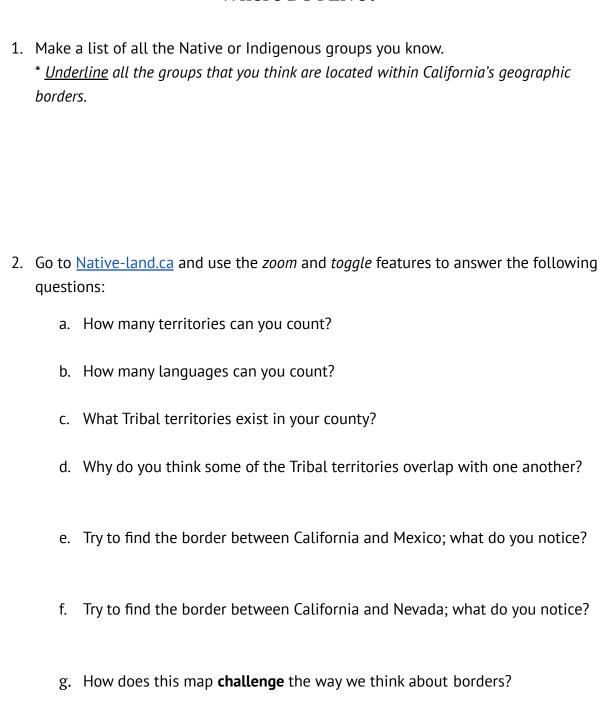


Name
Date:

Where Do I Live?

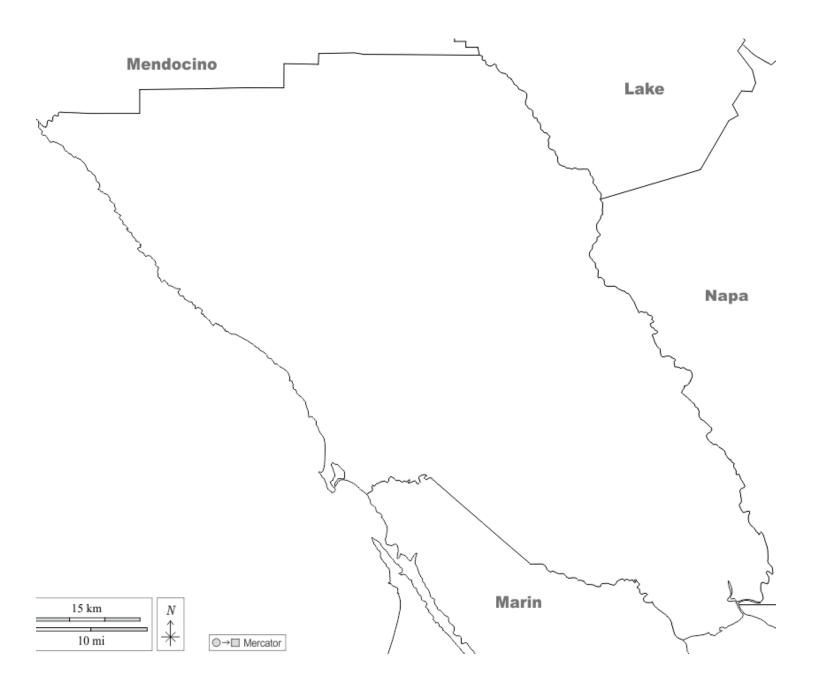




Sonoma County

Directions: Using the map provided, color and label the following:

- Tribal communities
- Forested areas (consider oaks, redwoods, pine trees, etc.)
- Water sources
- Valleys
- Hills and mountains

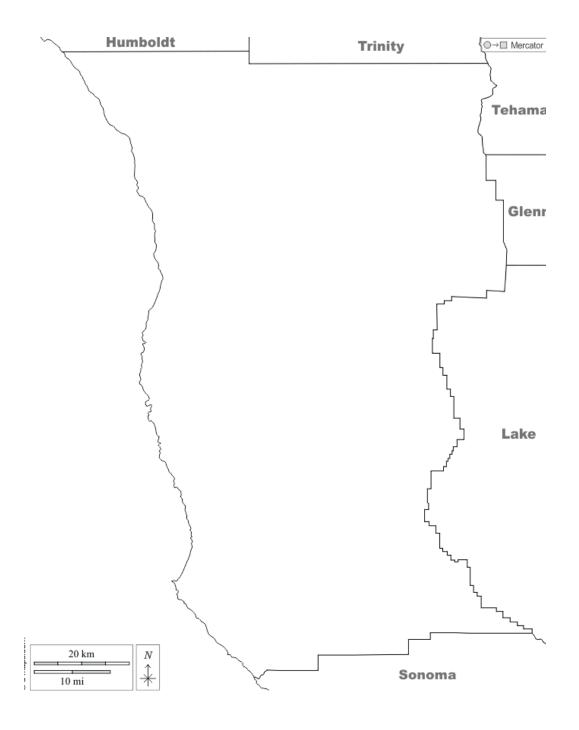




Mendocino County

Directions: Using the map provided, color and label the following:

- Tribal communities
- Forested areas (consider oaks, redwoods, pine trees, etc.)
- Water sources
- Valleys
- Hills and mountains





Lake County

Directions: Using the map provided, color and label the following:

- Tribal communities
- Forested areas (consider oaks, redwoods, pine trees, etc.)
- Water sources
- Valleys
- Hills and mountains

